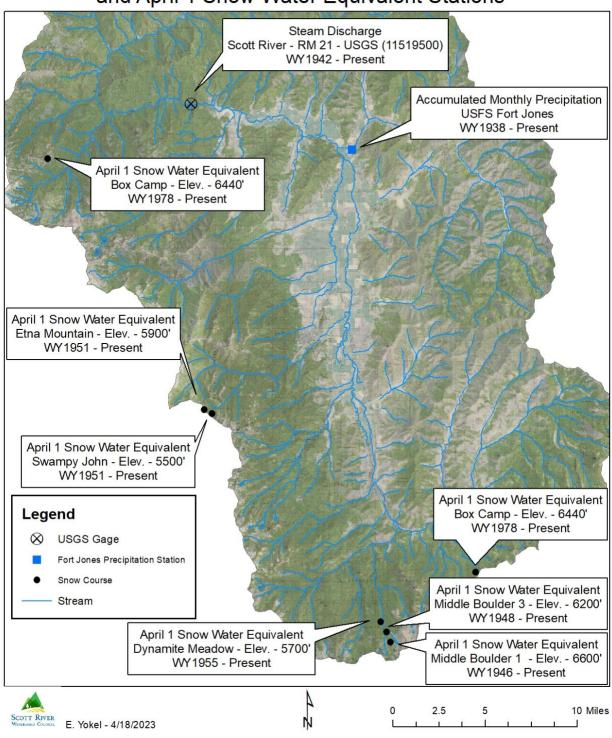
Scott River accumulated discharge, Fort Jones accumulated precipitation & April 1 Snow Water Equivalent Scott River Watershed Council

## Scott River Watershed Scott River Discharge, Accumulated Precipitation and April 1 Snow Water Equivalent Stations



Map 1 – Location of monitoring stations

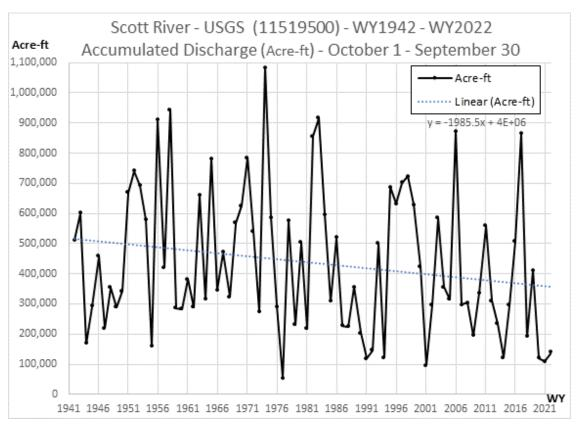


Figure 1 – Accumulated discharge (acre-ft) – October 1 through September 30 – WY1942 – WY2022

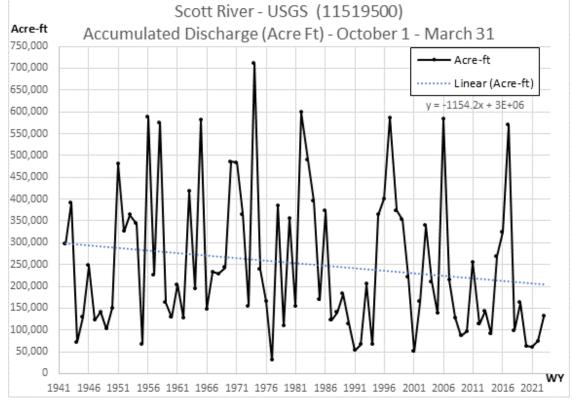


Figure 2 – Accumulated discharge (acre-ft) – October 1 through March 31 – WY1942 – WY2022

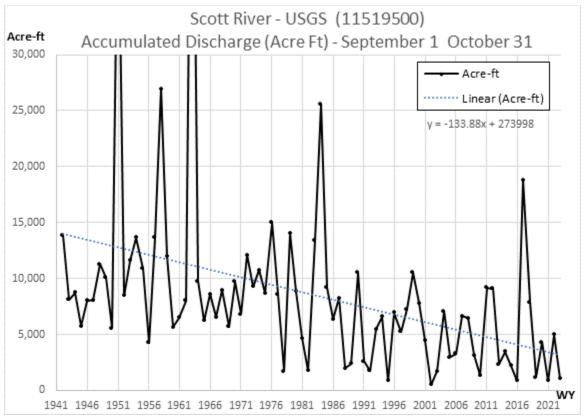


Figure 3 – Accumulated discharge (acre-ft) – September 1 through October 31 – WY1942 – WY2022 Accumultated Discharge (ac-ft) - October 1 - March 31

Water Year	Accum. Discharge (ac-ft)	Driest Rank
1977	30,821	1
2001	50,753	2
1991	52,981	3
2021	60,524	4
2020	63,115	5
1992	66,029	6
1994	66,323	7
1955	67,918	8
1944	72,172	9
2022	74,615	10
2009	86,263	11
2014	91,510	12
2023	131,102	25

Average (82 years) 250,826

Table 1 - Accumulated discharge (acre-ft) – October 1 through March 31 – 12 driest years and WY2023

## Accumulated Precipitation by Water Year at Fort Jones

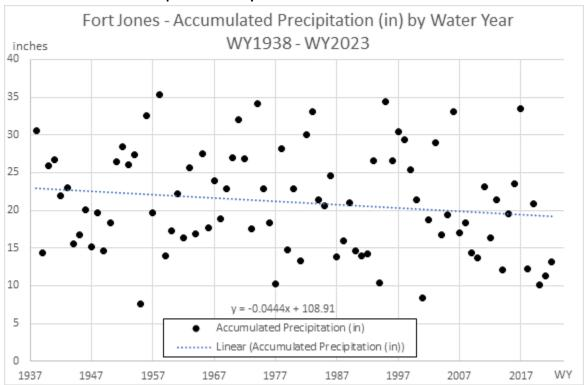


Figure 4 – Accumulated Precipitation (inches) at Fort Jones – Oct. 1 through Sept. 30 – WY1938 – WY2022

## April 1 Snow Water Equivalent

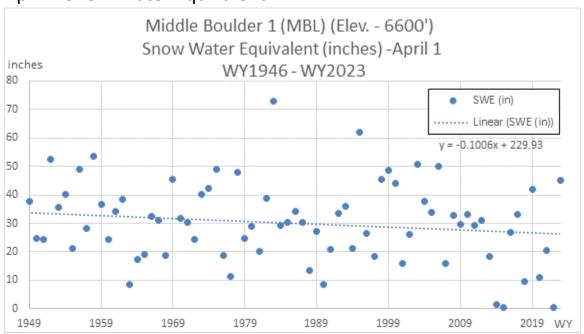


Figure 5 - April 1 Snow Water Equivalent - Middle Boulder 1 (Elev. - 6600') - WY1946 - WY2023

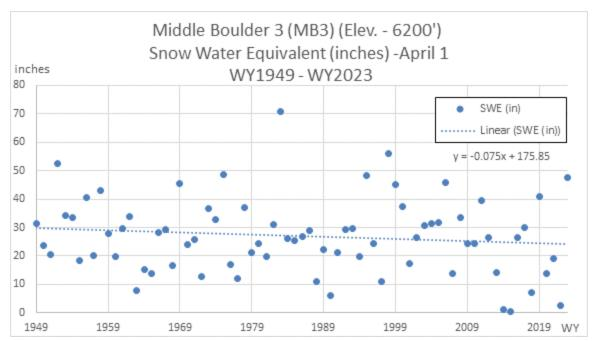


Figure 6 - April 1 Snow Water Equivalent - Middle Boulder 3 (Elev. - 6200') - WY1949 - WY2023

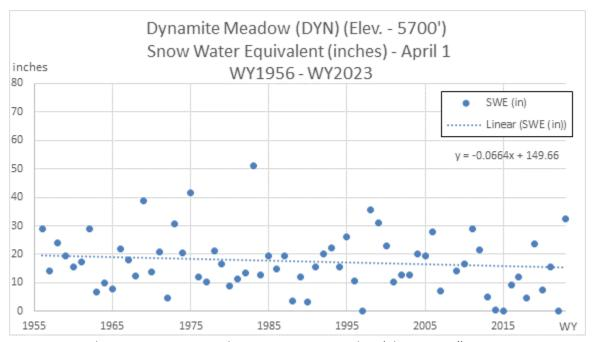


Figure 7 – April 1 Snow Water Equivalent – Dynamite Meadow (Elev. – 5700') – WY1956 – WY2023

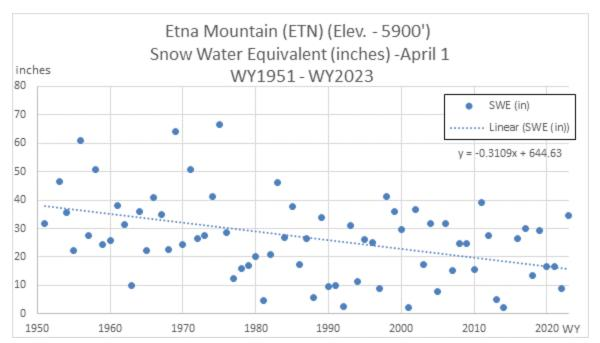


Figure 7 – April 1 Snow Water Equivalent – Etna Mountain (Elev. – 5900') – WY1951 – WY2023

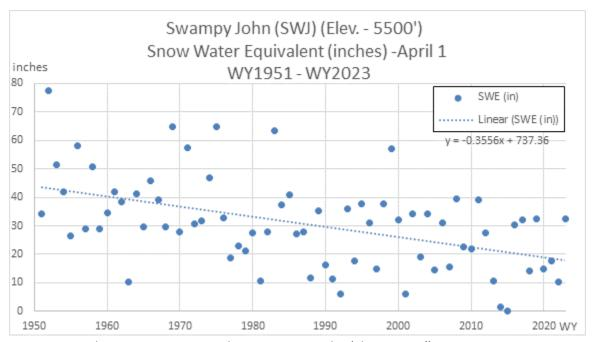


Figure 8 - April 1 Snow Water Equivalent - Swampy John (Elev. - 5500') - WY1951 - WY2023

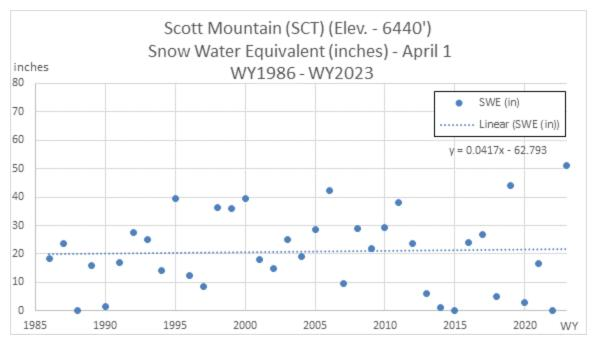


Figure 9 – April 1 Snow Water Equivalent – Scott Mountain (Elev. – 6440') – WY1986 – WY2023

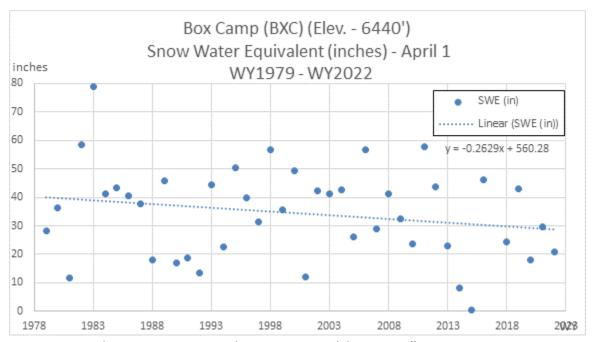


Figure 10 – April 1 Snow Water Equivalent – Box Camp (Elev. – 6440') – WY1979 – WY2022